210 150 WARE

KXion ALCUNIMETER SOFTIME

Cartes

Dolar

Resultant (mm)

G

-

250

Peset Loon

CABLES, ACCESSORIES & SOFTWARE



1

ase 3D Chait Deformation over time

1mr

Bas Shift correction

Admuth [7] 20.00 (\$

East displacement (mm)

Depth Ind

5

2







### KLION SOFTWARE

KLION is a powerful tool designed to manage vertical and horizontal inclinometer readings, spiral meter compensation and T-Rex extensometer surveys. The software was developed in cooperation with the Geohazard Monitoring Group (GMG) of CNR-IRPI (the Research Institute for Geo-hydrological Protection, a branch of CNR, the Italian National Research Council).

KLION allows to import data from B.R.A.IN systems and Archimede readout to create incremental, cumulative, local and absolute graphs. KLION permits to correct zero point and data elaboration according to the advanced suggestions published by Mikkelsen in 2003 in the article "Advances in Inclinometer Data Analysis".

KLION is supplied with two USB flash drives: one "installation flash drive" and one "licence flash drive". If the licence flash drive is plugged in, KLION can run on any compatible PC.

#### SYSTEM REQUIREMENTS

- Microsoft ® Windows ® Vista, 7, 8, 8.1, 10 (32 and 64 bit)
- RAM memory 512 MB
  minimum
- Hard Disk 100 MB for software installation
- Internet connection for up-dates
- Licence USB flash drive pluggen in

#### BENEFITS

- Advanced data elaboration
- 3-D inclinometer data view
- Compatible with old INCLI2
  files
- Fully customizable report plot
- Multilanguage
- With XML BRAIN file, user can import survey data and notes, site and casing names, descriptions and GPS coordinates, and many other information in one click.



### SOFTWARE MAIN FEATURES



User - oriented interface



Vertical and horizontal casings



**Spiral data correction** 



**Deformation over time** 



# KLION

### DESCRIPTION

All functions are displayed in a user-oriented interface that permits to manage most operations using a point and click action.

#### COMPATIBILITY

Vertical inclinometer Horizontal inclinometer T-Rex extensometer

Vertical inclinometer

Horizontal inclinometer T-Rex extensometer

Klion permits to set-up and manage both vertical and horizontal readings.

With deep borehole installations, casing twisting can occur. Klion software allows the automatic compensation of the inclinometer data with spiral meter survey.

For inclinometer readings, user can view data behaviour over the time in three specific depths. Default positions

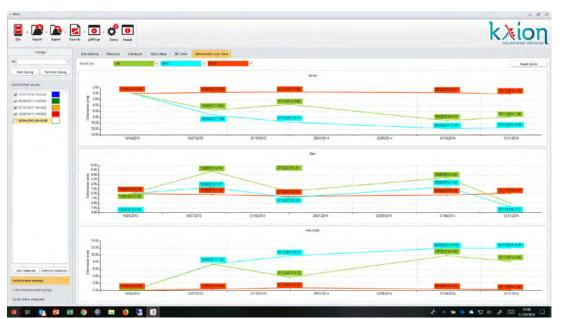
are top, bottom and middle, but is possible to customize

the depths with dedicated dropoff windows.

Vertical inclinometer

Horizontal inclinometer

Vertical inclinometer Horizontal inclinometer



DEFORMATION OVER TIME





## KLION

COMPATIBILITY

### FEATURE



Zoomi



Customiza



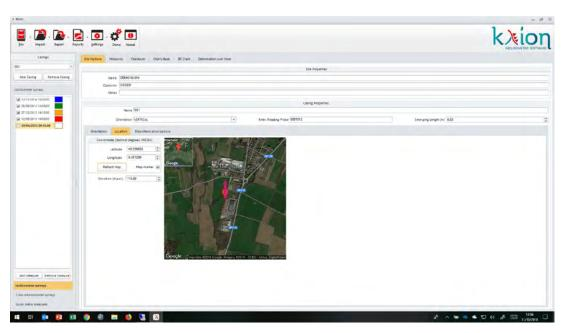
Multilangu



Geolocation and displacement vector

+ ning charts	All the graphs are presented in an automatic scale for a general overview of the readings. Klion permits to zoom- in or zoom-out with a simple mouse scroll. With simple right-click on the each graph, user can print or save it in different formats.	Vertical inclinometer Horizontal inclinometer T-Rex extensometer
cable report file	User can choose the report to generate: with all the elaborations, or only with inclinometer data, extensometer data, spiral data or check sum. After the creation, an advanced Word Processor permits to edit, format and print the report.	Vertical inclinometer Horizontal inclinometer T-Rex extensometer
	Klion is a native multilanguage software: it is available in English, Italian, French, Spanish and German.	Vertical inclinometer Horizontal inclinometer T-Rex extensometer
guage software		
2	Klion has a built-in Google Map tool that allows the borehole view on a map. Two displacement vectors are plotted over the map: the blue one represents the top borehole displacement direction and the red one represent the maximum	Vertical inclinometer Horizontal inclinometer T-Rex extensometer

displacement direction over all the borehole length.



DESCRIPTION

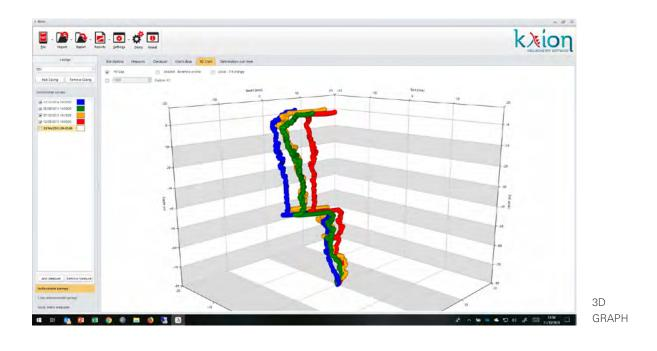
GEOLOCATION AND DISPLACEMENT VECTORS





### KLION

### FEATURE DESCRIPTION COMPATIBILITY If Klion is installed on a PC/notebook connected to the Vertical inclinometer Internet, it will be automatically updated. Horizontal inclinometer T-Rex extensometer **On-line software updates** With this powerful program, user can view the Vertical inclinometer inclinometer data elaborations in a 3D graph. Horizontal inclinometer Drag the mouse to rotate the graph in the space and scroll for zooming in and out. 3D graphs



All the information in this document is the property of Sisgeo S.r.l. and should not be used without permission from Sisgeo S.r.l. We reserve the right to change our products without prior notice. The datasheet is issued in English and other languages. In order to avoid discrepancies and disagreement on the interpretation of the meanings, Sisgeo Srl declares that English Language prevails.

### SISGEO S.R.L.

VIA F. SERPERO 4/F1 20060 MASATE (MI) ITALY PHONE +39 02 95764130 FAX +39 02 95762011 INF0@SISGE0.COM

### ADDITIONAL SUPPORT

SISGEO offers on-line assistance service to the Customers in order to maximize the performance of the system and training on the correct use of the instrument/readout.

For more information contact mail: **assistance@sisgeo.com**